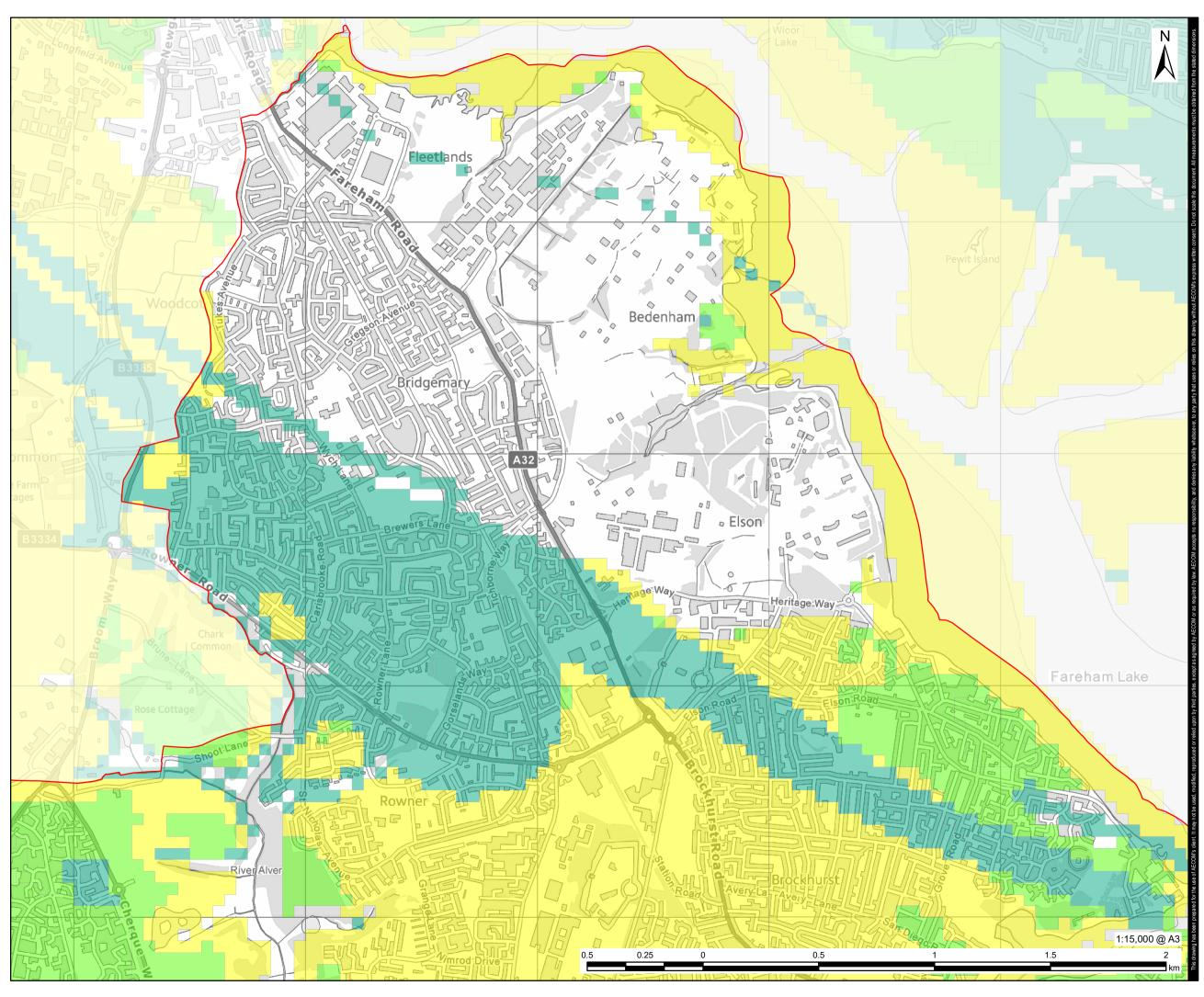
õ

S

App





PROJECT

Partnership for South Hampshire Strategic Flood Risk Assessment

CLIENT

Portsmouth City Council on behalf of Gosport Borough Council

CONSULTANT

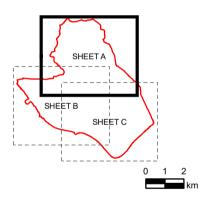
AECOM Limited Sunley House 4 Bedford Park Croydon, CR0 2AP www.aecom.com

LEGEND

LEGEND		
Gosport Borough Boundary		
Susceptibility to Groundwater Flooding		
Limited potential for groundwater flooding to occur		
Potential for groundwater flooding of property situated below ground level		
Potential for groundwater flooding to occur at surface		

Elsewhere: Not considered to be prone to groundwater flooding: based on rock type.

OVERVIEW



NOTES

© Environment Agency copyright and/or database right 2022. Reproduced from Ordnance Survey digital map data © Crown copyright 2022. All rights reserved. Licence number 0100031673. Additional layers provided by Hampshire County Council, March, 2022. Derived from 1:50,000 scale BGS Digital Data under Licence No. 2022/023A British Geological Survey © and Database Right UKRI. All rights reserved. This map is intended to provide a strategic overview and should not be used to assess individual properties. Refer to the accompanying SFRA Report for details of the

accompanying SFRA Report for details of the datasets and purpose of their use.

ISSUE PURPOSE

For Information

PROJECT NUMBER

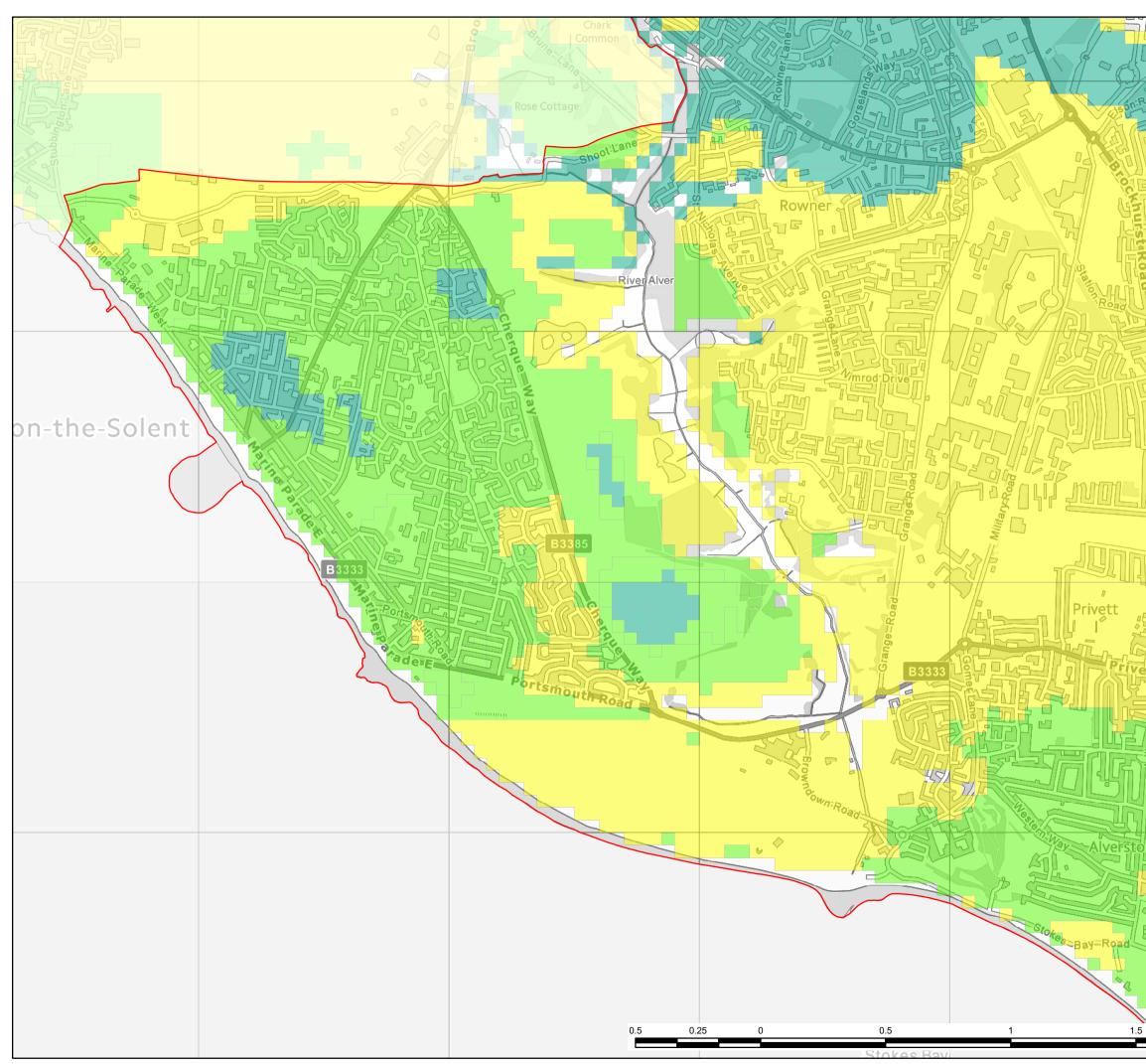
60653132

FIGURE TITLE

Susceptibility to Groundwater Flooding Sheet 1 of 3

FIGURE NUMBER

Figure 5A







PROJECT

Partnership for South Hampshire Strategic Flood Risk Assessment

CLIENT

Portsmouth City Council on behalf of Gosport Borough Council

CONSULTANT

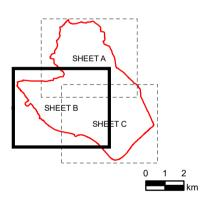
AECOM Limited Sunley House 4 Bedford Park Croydon, CR0 2AP www.aecom.com

LEGEND

	Gosport Borough Boundary	
Susceptibility to Groundwater Flooding		
	Limited potential for groundwater flooding to occur	
	Potential for groundwater flooding of property situated below ground level	
	Potential for groundwater flooding to occur at surface	

Elsewhere: Not considered to be prone to groundwater flooding: based on rock type.

OVERVIEW



NOTES

© Environment Agency copyright and/or database right 2022. Reproduced from Ordnance Survey digital map data © Crown copyright 2022. All rights reserved. Licence number 0100031673. Additional layers provided by Hampshire County Council, March, 2022. Derived from 1:50,000 scale BGS Digital Data under Licence No. 2022/023A British Geological Survey © and Database Right UKRI. All rights reserved. This map is intended to provide a strategic overview and should not be used to assess individual properties. Refer to the accompanying SFRA Report for details of the

accompanying SFRA Report for details of the datasets and purpose of their use.

ISSUE PURPOSE

For Information

PROJECT NUMBER

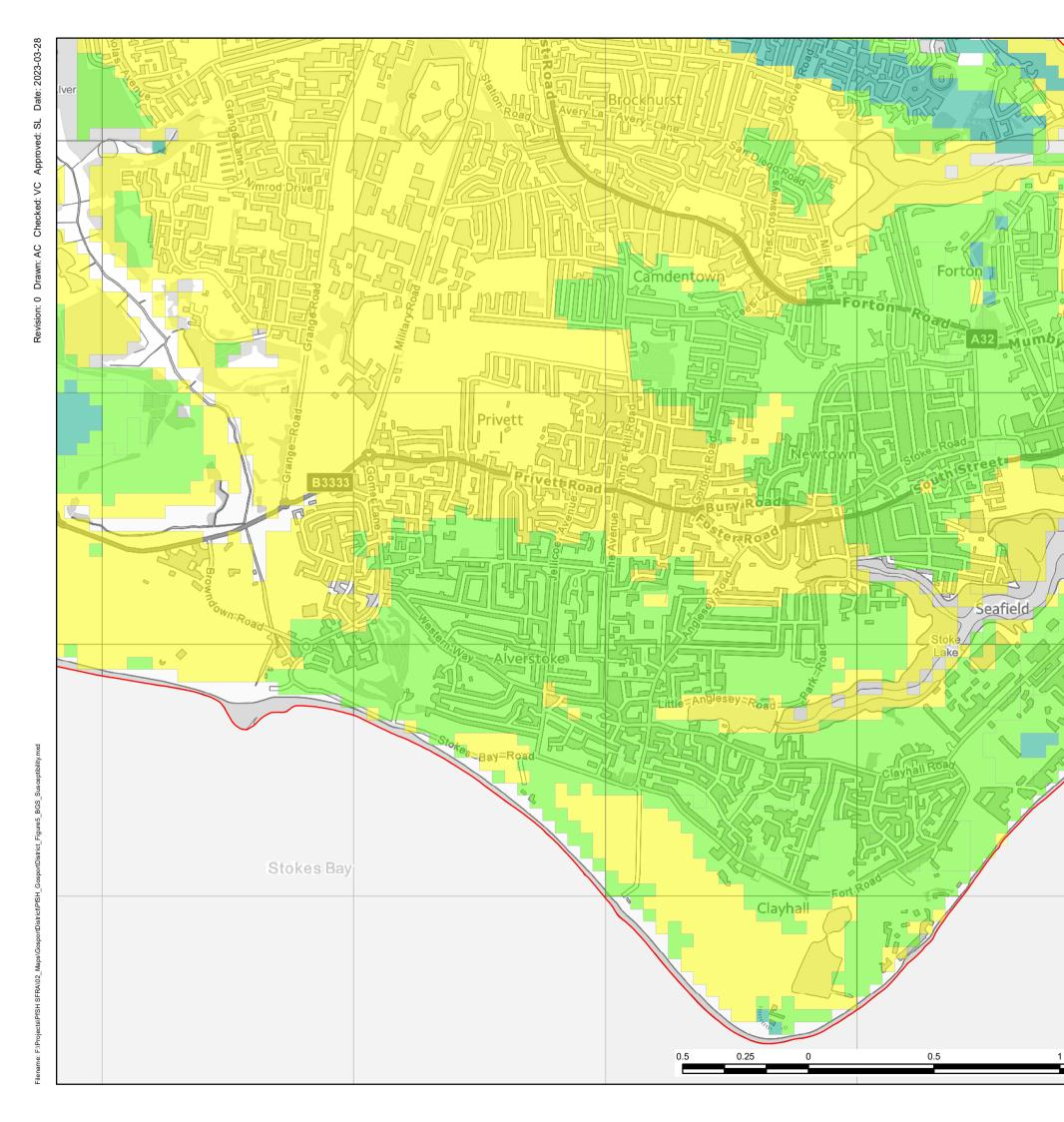
60653132

FIGURE TITLE

Susceptibility to Groundwater Flooding Sheet 2 of 3

FIGURE NUMBER

Figure 5B





2 0 5

П



PROJECT

Partnership for South Hampshire Strategic Flood Risk Assessment

CLIENT

Portsmouth City Council on behalf of Gosport Borough Council

CONSULTANT

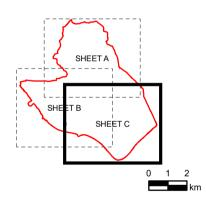
AECOM Limited Sunley House 4 Bedford Park Croydon, CR0 2AP www.aecom.com

LEGEND

	10	
	Gosport Borough Boundary	
Susceptibility to Groundwater Flooding		
	Limited potential for groundwater flooding to occur	
	Potential for groundwater flooding of property situated below ground level	
	Potential for groundwater flooding to occur at surface	

Elsewhere: Not considered to be prone to groundwater flooding: based on rock type.

OVERVIEW



NOTES

© Environment Agency copyright and/or database right 2022. Reproduced from Ordnance Survey digital map data © Crown copyright 2022. All rights reserved. Licence number 0100031673. Additional layers provided by Hampshire County Council, March, 2022.

County Council, March, 2022. Derived from 1:50,000 scale BGS Digital Data under Licence No. 2022/023A British Geological Survey © and Database Right UKRI. All rights reserved. This map is intended to provide a strategic overview and should not be used to assess individual properties. Refer to the accompanying SERA Report for details of the

accompanying SFRA Report for details of the datasets and purpose of their use.

ISSUE PURPOSE

For Information

PROJECT NUMBER

60653132

FIGURE TITLE

Susceptibility to Groundwater Flooding Sheet 3 of 3

FIGURE NUMBER

Figure 5C