

Figures

Figure 2.1 – Study Area Zone Plan

Figure 2.2 – Portsmouth, Havant and Gosport Zone Plan

Figure 2.3 – Fareham Zone Plan

Figure 2.4 – UK Zone Plan

Figure 3.2 – Location and Scale of Housing Development

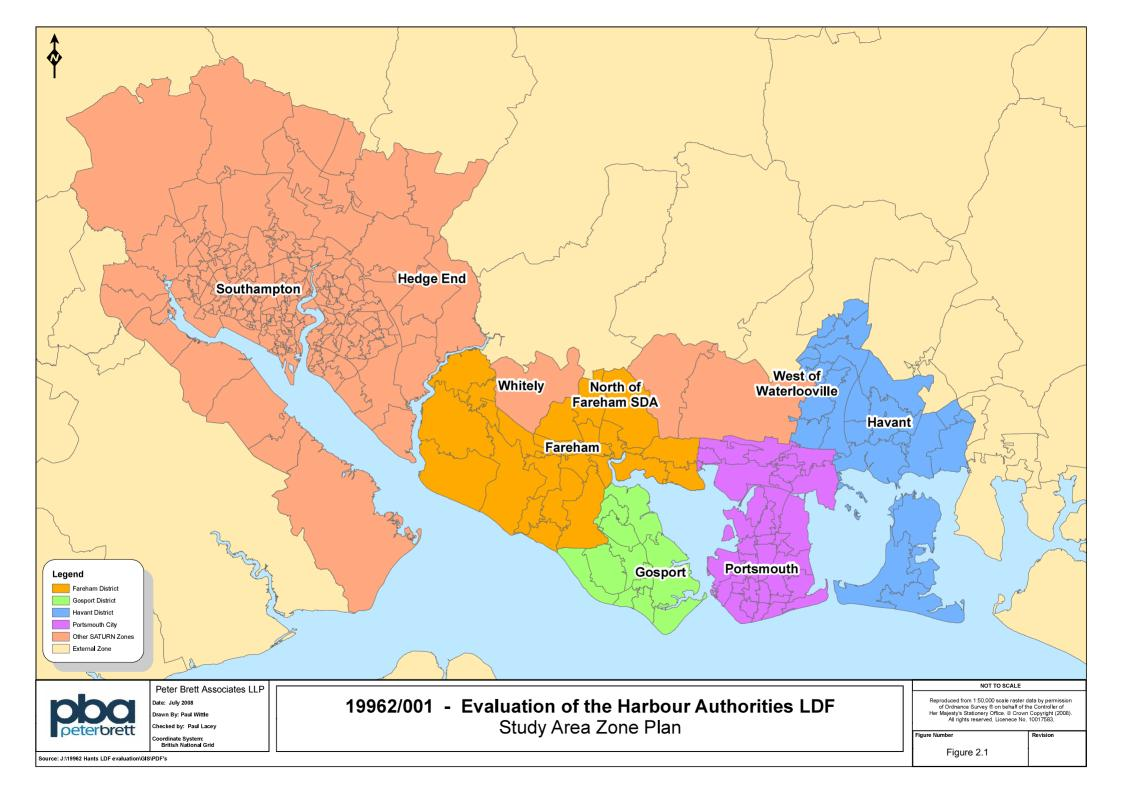
Figure 3.3 – Location and Scale of Employment Development

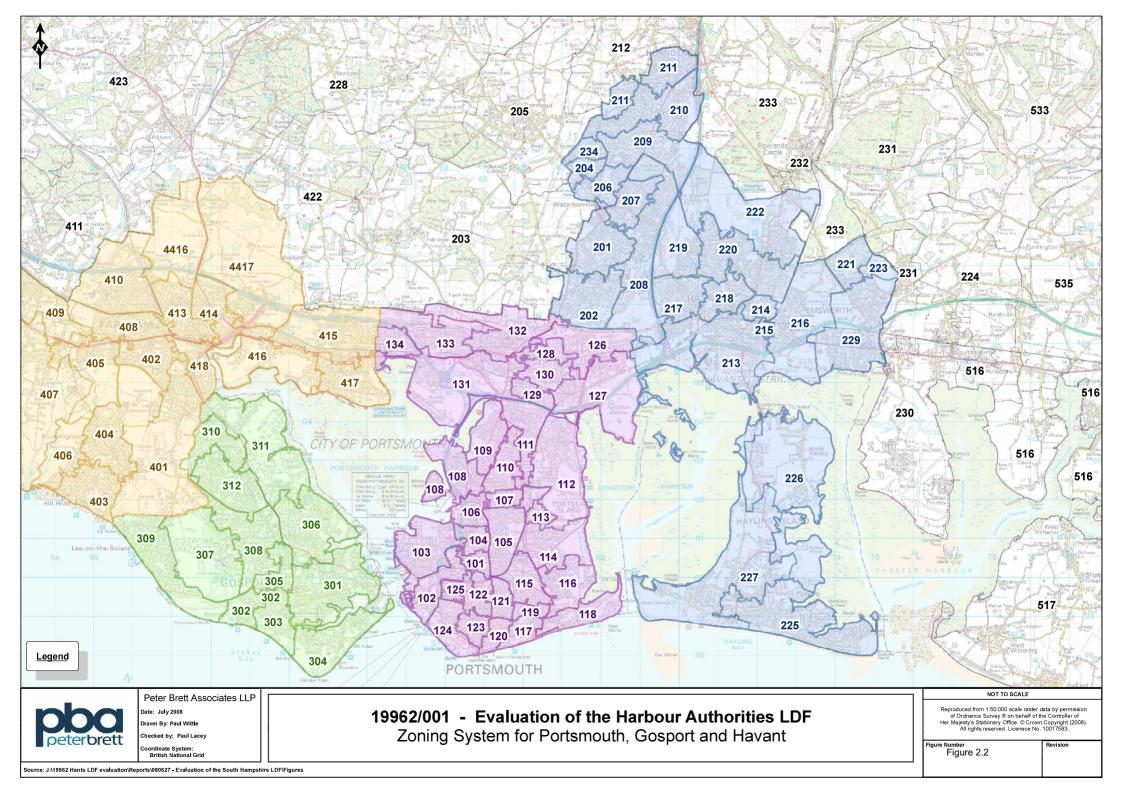
Figure 3.4 – Location and Scale of Retail Development

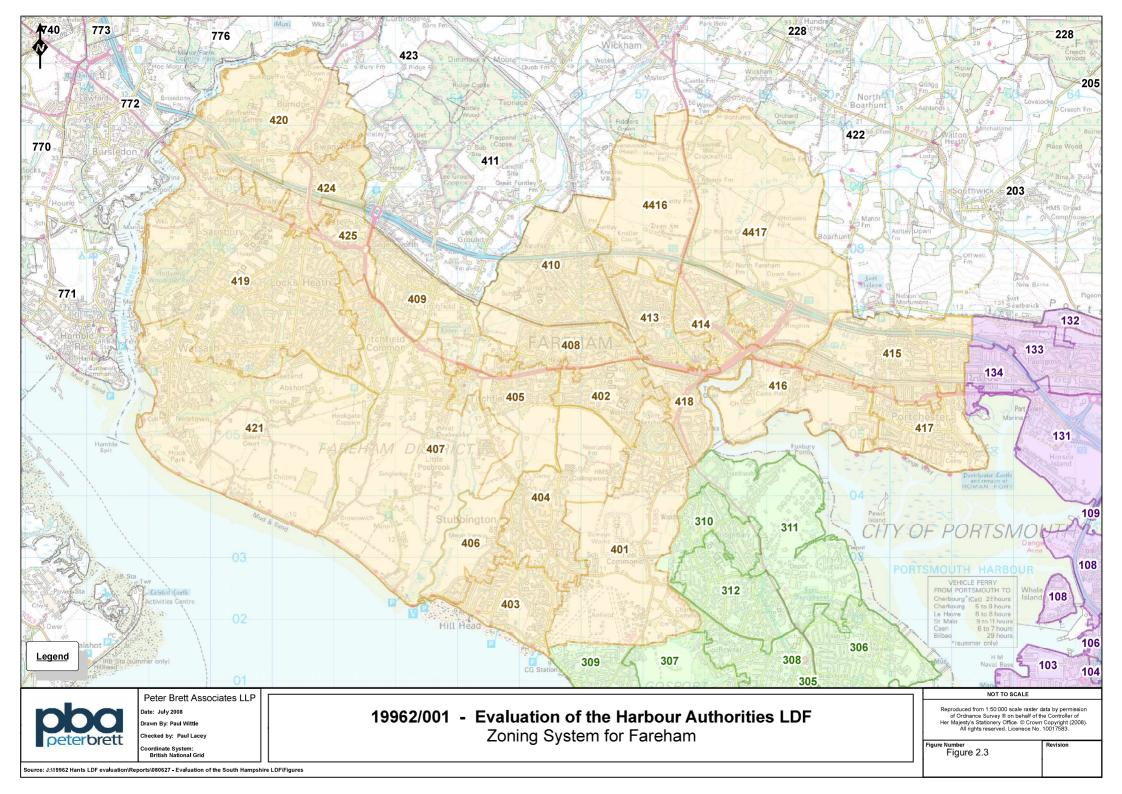
Figure 6.1 – 2006 Base Saturn Network

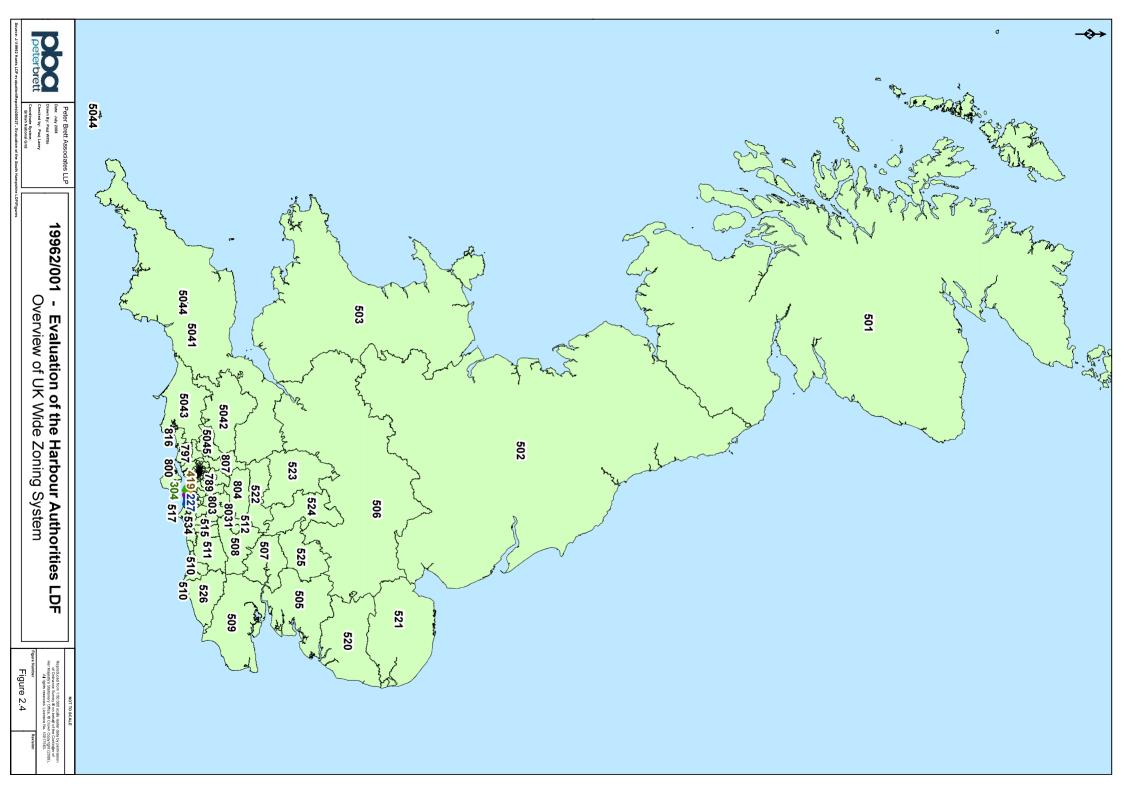
Figure 6.2 – Location of Validation Counts

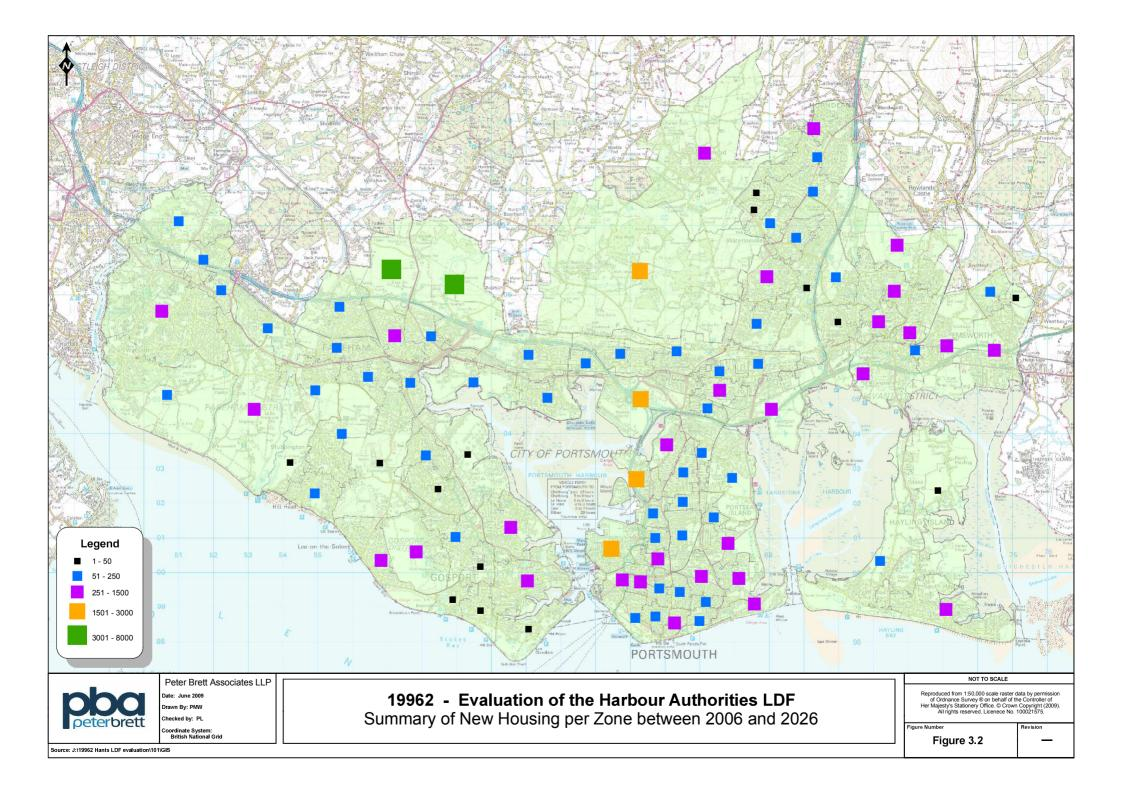


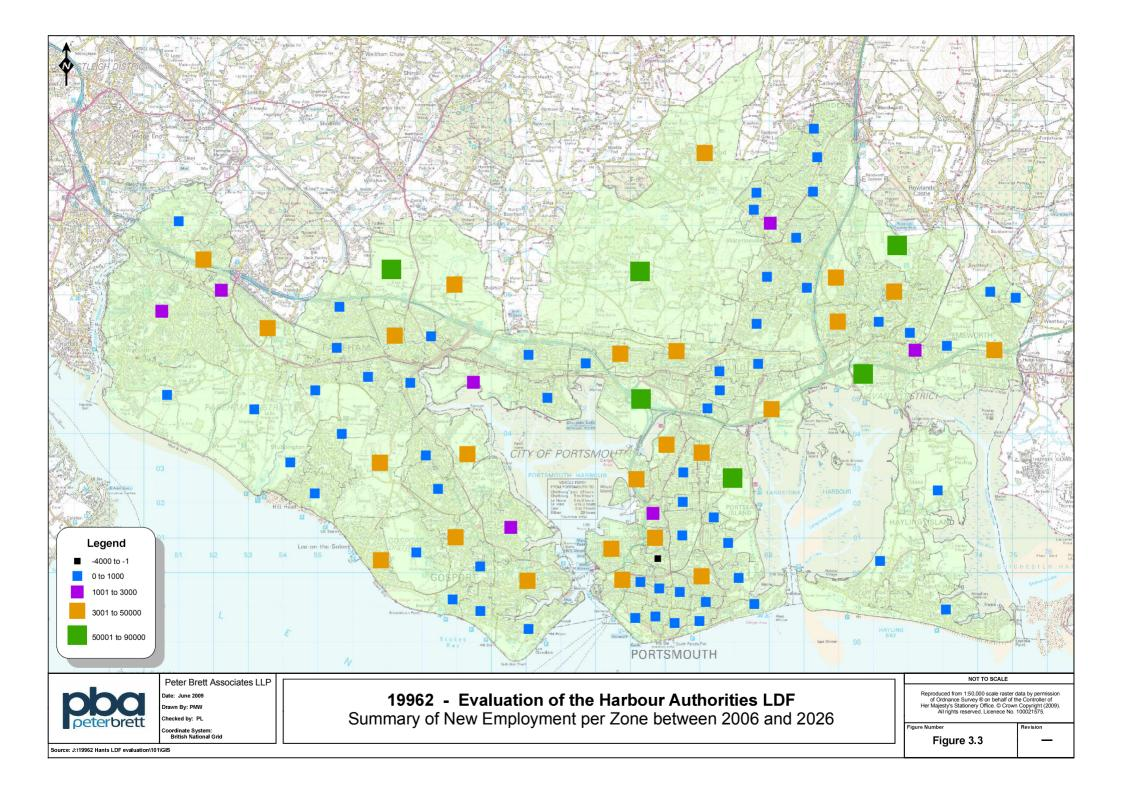


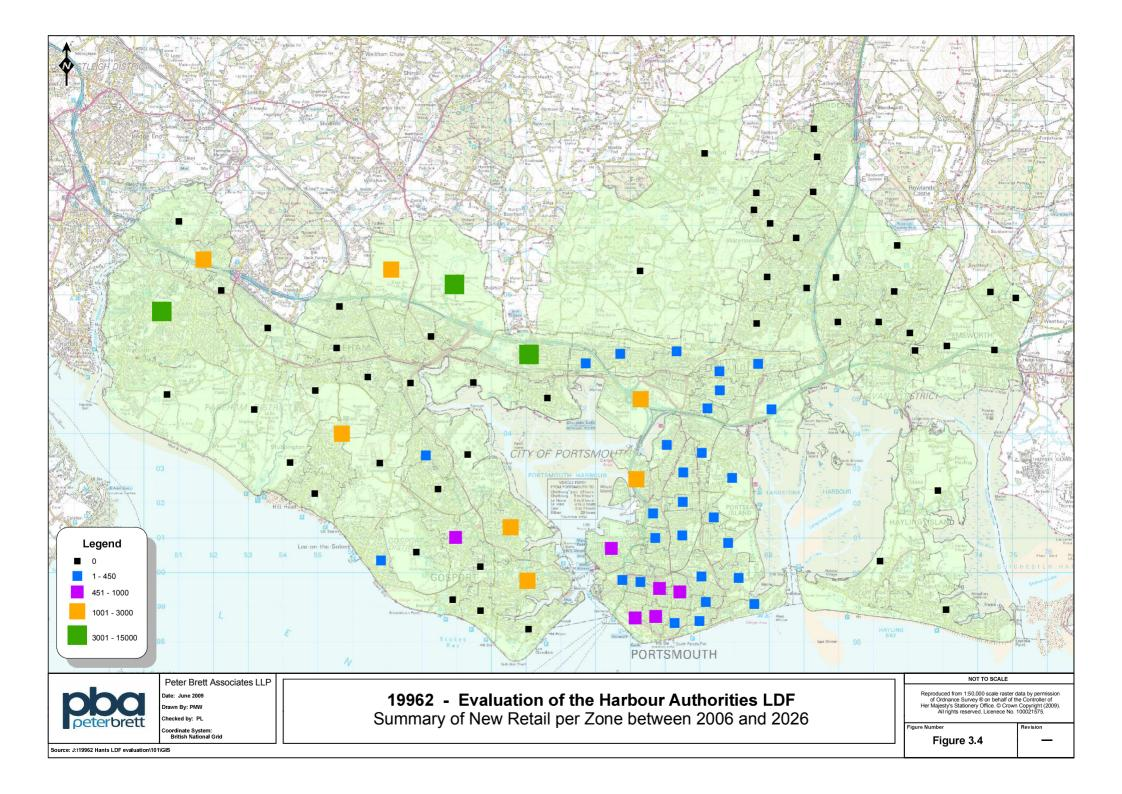


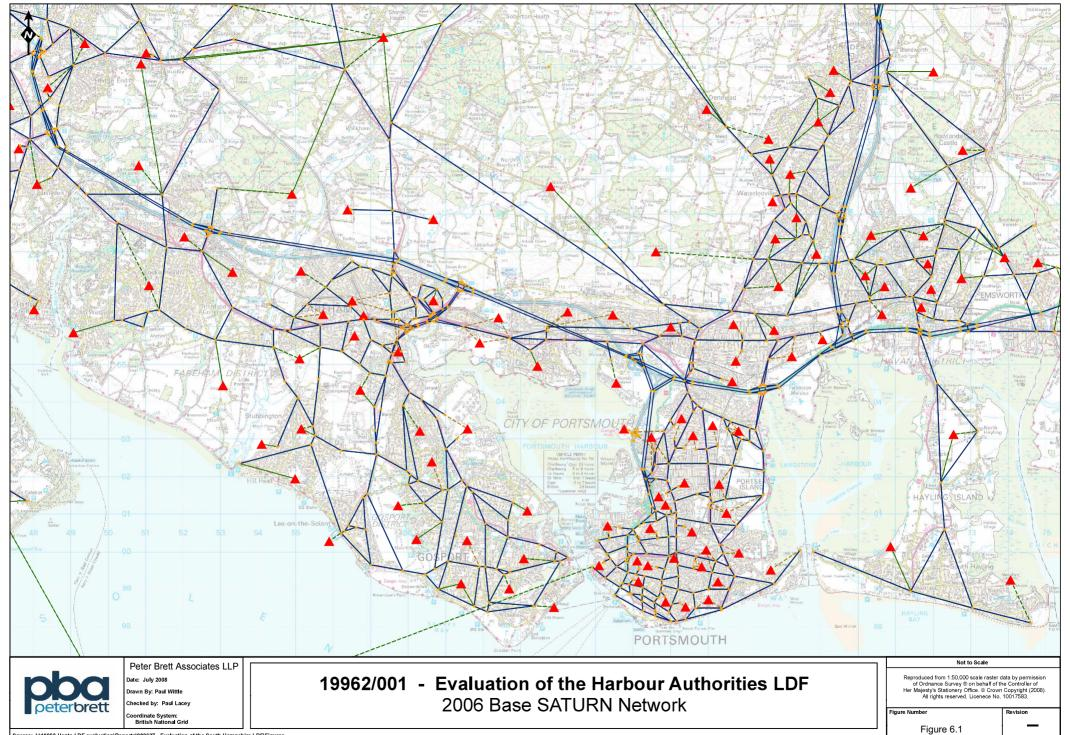












Source: J:\19962 Hants LDF evaluation\Reports\080627 - Evaluation of the South Hampshire LDF\Figures

