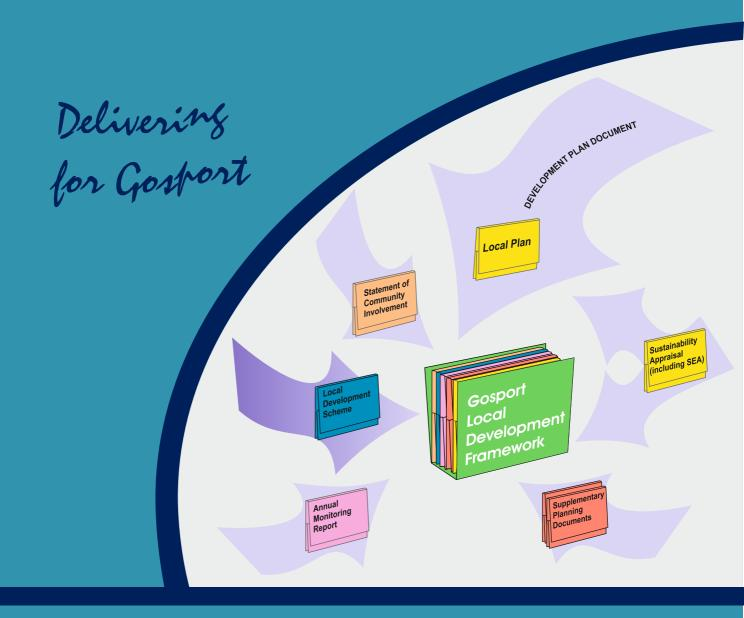
## **Gosport Borough Council**

# Local Development Framework

## **Local Development Scheme**

November 2014





## **GOSPORT LOCAL DEVELOPMENT SCHEME**

6<sup>th</sup> Review - November 2014



# For further information on this Document please contact planningpolicy@gosport.gov.uk or tel 023 9254 5461

### **GOSPORT LOCAL DEVELOPMENT SCHEME**

#### - CONTENTS -

1.0	Introduction		1
2.0	Transition from adopted local plan to the new local plan		
3.0	Composition and Structure of Gosport Local Development Framework		4
4.0	Preparation of the Gosport Local Development Framework		7
5.0	Resource Considerations		9
6.0	Monito	ring and Review of the Local Development Scheme	11
Appe	ndix 1:	Secretary of State's Direction on 'Saved Policies in the Gosport Borough Local Plan Review'	12
Appe	ndix 2:	Local Plan Preparation Process	16
Appe	ndix 3:	Gosport Local Plan Profile	17
Appe	ndix 4:	Programme for Gosport Local Plan (2011-2029)	19
Gloss	ary of T	erms	20

#### THE GOSPORT LOCAL DEVELOPMENT SCHEME

#### 1.0 Introduction

#### **Background**

- 1.1 The Planning & Compulsory Purchase Act 2004 as amended by the Planning Act 2008 sets out the process for preparing Development Plans. Under this system the Development Plan comprised the Regional Spatial Stategy (SE Plan) and a range of Local Development Documents which included a Core Strategy and other Development Plan Documents as appropriate. This system has been further amended by the Localism Act 2011 which abolished Regional Spatial Strategies thereby making the Development Plans prepared by Local Authorities the only statutory Development Plans.
- 1.2 The Coalition Government published in 2012 a National Planning Policy Framework (NPPF) which provides guidance on the preparation of development plans. A key feature of the NPPF is the requirement to prepare a single Local Plan and that additional Development Plan Documents should only be used where clearly justified.
- 1.3 As part of the development plan system the Borough Council is required to prepare a Local Development Scheme (LDS), which is intended to set out the documents that the Authority will produce for a three year period.
- 1.4 A Glossary of Terms relating to the production of development plans is included at the end of this document.

#### The Purpose of the Local Development Scheme

- 1.5 The Gosport Local Development Scheme will tell people how Gosport Borough Council, as the local planning authority for its area, will develop the Local Development Framework. This is the sixth review of the Local Development Scheme and it shows the Council's proposed timetable for the production of Local Development Documents up to June 2019.
- 1.6 The LDS main purposes are to:
  - a) explain which documents will make up the Gosport LDF and how they relate to each other;
  - b) set out the timetable for the preparation and adoption of the documents, including the stages where community involvement will take place and they will be examined in public by an independent inspector.

1.7 Whilst the Localism Act no longer requires local authorities to submit their LDSs to the Department of Communities and Local Government (DCLG) local planning authorities are required to notify the Planning Inspectorate when Development Plans are timetabled to be examined.

#### 2.0 Transition from adopted Local Plan to new Local Plan

- 2.1 Current arrangements allow for the policies and proposals in the existing adopted Local Plan to be `saved' for a period of three years.
- 2.2 The Gosport Borough Local Plan Review was adopted on 17 May 2006 and under the provision of the Planning and Compulsory Purchase Act 2004 would have expired on 16 May 2009. However, policies can be extended beyond this date subject to the Secretary of State's agreement. The Secretary of State issued a direction under paragraph 1(3) of Schedule 8 to the Planning and Compulsory Purchase Act 2004 on 6 May 2009. This Direction saved a number of policies in the Local Plan Review. A copy of the Direction is included as Appendix 1.
- 2.3 All the saved policies will be kept under review and their performance will be assessed in the Annual Monitoring Report. It is intended that they will, in due course, be replaced by policies in the Development Plan Documents (DPDs). It may become apparent through the assessments in the Annual Monitoring Report and from other evidence that there is no longer a need for a particular policy to be saved. In this case the policy would not be replaced in a DPD.
- 2.4 In addition to the Local Plan Review a number of Supplementary Planning Documents (SPDs) have been saved. These are for the following topics:

Marine Parade Area of Special Character (2007); Daedalus (2011); Design Guidance (2014) and; Parking (2014)

2.5 The National Planning Policy Framework indicates that due weight should be given to 'saved' policies in existing plans according to their degree of consistency with the framework. It further says that the weight given to policies in emerging plans will depend on their stage of preparation and their consistency with the framework.

## 3.0 Composition and Structure of Gosport Local Development Framework

#### What is the LDF?

3.1 The Local Development Framework is a suite of documents that comprise the statutory development plan documents (DPDs) for an area together with non statutory local development documents that support the development plan.

#### **Current Development Plan**

- 3.2 The present Development Plan for Gosport Borough comprises the following:
  - Hampshire Minerals and Waste Local Plan 2013
  - Gosport Borough Local Plan Review 2006 (Saved policies).

#### **Future Development Plan**

- 3.3 Prior to the publication of the National Planning Policy Framework Gosport BC had intended to publish two development plan documents (DPDs), a separate Core Strategy and a Site Allocations and Delivery DPD. However due to the need to gather further evidence on strategic sites there is now opportunity to prepare a comprehensive single document in line with the NPPF. There are many benefits in preparing a single document a local plan. These include:
  - one document that is easier for the public and developers to understand;
  - simplified consultation procedures incorporating the consultation already undertaken on the draft Core Strategy;
  - only one Examination in Public instead of two:
  - opportunity to gather update information for key development sites;
  - the adopted local plan would probably be in place before the Site Allocation and Delivery DPD was adopted; and
  - the implications of the NPPF could be fully considered.
- 3.4 In due course, the Development Plan will comprise the following:
  - Gosport Borough Local Plan 2011-2029
  - Hampshire Minerals and Waste Plan 2013
- 3.5 The Development Plan will be supported by Supplementary Planning Documents where appropriate which will be linked to policies in the Local Plan.

#### **Gosport Borough Local Plan 2011-2029**

3.6 The Local Plan is a DPD which will set out the key elements of the planning framework for the area. It will comprise a vision and strategic objectives for the area, along with a spatial strategy including the identification of key

regeneration areas and a key diagram. It will allocate land for new development for housing, retail, economic development, recreation and community uses. It will also contain a series of Development Management policies which will provide more detailed guidance to assess planning applications. Importantly there will be a monitoring and implementation framework. The Gosport Borough Local Plan 2011-2029 will replace all the saved policies in the Gosport Borough Local Plan 2006.

- 3.7 A more detailed profile for the local plan indicating its role, extent, chain of conformity, timetable and evidence required is shown in Appendix 3. A detailed programme for the preparation of the local plan is shown by use of a GANTT chart in Appendix 4.
- 3.8 Initially the Proposals Map of the Gosport Borough Local Plan Review will be 'saved'. The Proposals Map will be replaced with a new Policies Map when the new Gosport Borough Local Plan 2011-2029 is adopted. The Policies Map will geographically identify the adopted development plan policies of the Local Planning Authority. It will include areas of protection such as Conservation Areas, as well as sites for particular land use and transport proposals. It will also show minerals and waste designations affecting the Borough set out in the Hampshire Minerals & Waste Plan.

#### **Gosport Borough Local Plan Review 2016-2036**

3.9 The Partnership for South Hampshire (PUSH) are curently reviewing the South Hampshire Strategy which collectively looks at the objectively assessed housing and employment needs across the south Hampshire sub region with a view through the Duty to Cooperate to distribute housing and employment across the consituent local authorities. This strategy is likely to be finalised in mid 2016 and will be of such significance that it will trigger a review of the Gosport Borough Local Plan 2011-2029. Accordingly a tentative programme for the Gosport Borough Local Plan Review 2016-2036 has been set out in Appendices A and B.

#### **Other Local Development Documents**

#### Statement of Community Involvement

3.10 The Statement of Community Involvement (SCI) sets out how the community will be consulted and involved in the preparation and revision of documents that will comprise the LDF. It sets out the Local Planning Authority's approach to community involvement on planning applications within the Borough. The SCI was reviewed and adopted in September 2012 in light of the NPPF and new regualtions (<a href="https://www.gosport.gov.uk/ldf">www.gosport.gov.uk/ldf</a>).

#### **Supplementary Planning Documents**

3.10 Supplementary Planning Documents (SPDs) provide more detailed guidance to explain policies and proposals set out in Development Plan Documents.

They may include a development brief for an allocated site setting out in more detail how a site should be developed, or more detailed guidance on how a particular policy (or policies) should be implemented. SPDs are not subject to an independent public examination but can undergo sustainability appraisal. Timetables for their preparation will be published on the Local Development Framework pages on the Council's website.

#### **Community Infrastrucutre Levy**

3.11 It is intended that the Community Infrastructure Levy (CIL) will be introduced alongside the Local Plan. The CIL will generally replace the need to take developer contributions currently secured through a Section 106 Agreement with a tariff being placed on certain types of development. A key element of introducing CIL is the preparation of a CIL Charging Schedule which will determine how much the tariff should be. The CIL Charging Schedule needs to be informed by evidence studies to understand the viability issues surrounding development. A timetable will therefore be set for the preparation of the CIL charging schedule and it will be published on the Council's website. Although the CIL document is not a DPD the charging schedule will be subject to independent examination, which could take place concurrently with a Local Plan examination.

#### **Geographical coverage of the Local Development Documents**

3.12 The Gosport Borough Local Plan will provide development plan policies for the whole borough. It is recognised that some SPDs may be prepared on a geographical basis. Details of these will be placed on the Gosport Borough Council's website.

#### 4.0 Preparation of the Gosport Borough Local Plan 2011-2029

#### Process of preparing a Local Plan (DPD)

4.1 The process for preparing the Local Plan is shown in the flow diagram in Appendix 2. In summary it involves gathering appropriate evidence, preparing a draft plan for consultation, revising the plan for a further round of consultation and then submitting it for examination by an inspector who then makes recommendations on it soundness and whether it should be adopted. The Gosport Borough Local Plan 2011-2029 will be prepared having regard to the substantial consultation that has already taken place on the draft Core Strategy.

#### **Evidence Base**

- 4.5 A fundamental step in the process of preparing a local plan is the gathering of sufficient evidence which is robust enough to support planning policies. The local plan needs to take account of the Sustainable Community Strategy prepared by the Gosport Partnership (the Local Strategic Partnership). A key piece of evidence is the Gosport Sustainability Profile which is prepared in conjunction with the Gosport Partnership. The Sustainability Profile provides a comprehensive database of statistics drawn from a wide range of sources.
- 4.6 There will be a need to gather evidence on more specific topics and this will be collected either by in-house research or when necessary by commissioning external advice. The Local Plan profile in Appendix 3 shows where further evidence will be gathered by the preparation of specialist reports. The list in the profile is not necessarily exhaustive and other items of evidence are likely to be published in the course of preparing the local plan. A list of evidence studies supporting the Local Plan is published on the Gosport website.

#### **Community Involvement**

4.7 The progress of the local plan will be aided and informed by informal and statutory periods of community involvement. The profile in Appendix 3 and the GANTT Chart in Appendix 4 all give an indication of when these periods will occur. Public consultation will be guided by the Statement of Community Involvement.

#### **Sustainability Appraisal**

4.8 A Sustainability Appraisal (SA) will be undertaken for the Local Plan policies to assess their economic, environmental and social impact, and to ensure that the policies and proposals will promote sustainable development. The SA will ensure that the requirements of the Strategic Environmental Assessment (SEA) Directive are met. A Scoping Report for the Core Strategy has been prepared which includes the Gosport Baseline Information and a review of all the relevant strategies affecting the Borough. A separate scoping report has

been prepared for the Site Allocations and Delivery DPD. These can be viewed at <a href="www.gosport.gov.uk/ldf">www.gosport.gov.uk/ldf</a>. It is considered these scoping reports provide an adequate basis to prepare a Sustainability Appraisal for the Local Plan. Work already undertaken for the SA for the draft Core Strategy will be incorporated into the SA for the Local Plan.

#### **Examination and Adoption**

4.9 DPDs must be submitted to the Secretary of State for independent examination. The Planning Inspectorate will assess the document for soundness and ensure that it conforms with the National Planning Policy Framework. It is anticipated that the emphasis on community involvement will successfully resolve more issues at earlier stages prior to the plan being published for representations on its soundness. A key component is demonstrating that Gosport Borough Council has met it's 'Duty to Cooperate' when preparing the local plan. The Examination considers the soundness of the plan against a number of tests rather than examining individual objections. The inspector will then publish a report of findings and recommendations which may lead to adoption.

#### 5.0 Resource Considerations

- 5.1 A crucial element in the successful delivery of an up to date Local Development Framework for Gosport will involve effective resource management and allocation.
- 5.2 Gosport Borough Council is a relatively small authority with limited financial and staff resources so it is particularly important to ensure resources are well directed.

#### Who will do the Work?

Overall responsibility for the successful delivery and implementation of the Gosport Local Development Framework will be with the Planning Policy Section of the Borough Council's Legal Democratic and Planning Services Unit. Much of the work of the Section will be dedicated to the preparation of Local Development Documents. The structure of the Planning Policy Section is set out below:

Head of Planning Policy

Principal Planning Officer Senior Planner (temporary)

Senior Planning Officer p/t Cartographic & Technical Officer p/t

5.4 Officers from other sections in the Legal Democratic and Planning Services Unit of the Borough Council will also have involvement in aspects of the preparation of the Local Development Framework. In particular the following linkages are anticipated:

Control of Development : Legal Democratic and Planning Services Conservation & Design: : Legal Democratic and Planning Services : Legal Democratic and Planning Services Legal Issues : Legal Democratic and Planning Services

Economic Development: : Chief Executive's Unit
Corporate Policy : Chief Executive's Unit
Countryside & Recreation : Chief Executive's Unit
Housing : Housing Services

Coastal Defence : Chief Executive's Unit (Coastal Partnership)

Recycling Issues : Chief Executive's Unit (Street Scene)
Pollution Issues : Housing Services (Environmental Health)

Funding of Projects : Financial Services (Accountancy)

- 5.5 The Borough Council will also continue its established working relationships with officers of Hampshire County Council on a range of topics. It will also work in partnership with other authorities in the Partnership for Urban South Hampshire (PUSH), with a particular emphasis on joint studies and cooperative policy development.
- 5.6 Similarly, the Borough Council will work with organisations such as the Environment Agency, English Heritage, Natural England, the Solent Local Enterprise Partnership, the Hampshire & Isle of Wight Local Nature Partnership, the Wildlife Trust, the Queen's Harbour Master and given the continuing importance of Defence land holdings, Defence Infrastructure Organisation.
- 5.7 Additional resources will be contracted to undertake particular tasks or to meet deadlines at times of particular pressure. In some cases this may involve individual officers from other departments, other local authorities and in other cases external consultants, including specialist consultants. Wherever possible these additional resources should either have a sound knowledge of planning issues in Gosport and South Hampshire, or should have sound experience of the specialist work required.

#### **Risk Assessment**

5.8 The preparation of the LDS will allow for more effective resource planning, but inevitably there will be various factors, mainly unforeseen, which will affect the programmes for the preparation of Local Development Documents. This could include the following:

Staff illness and incapacitation

Staff leaving or retiring

Recruitment problems associated with a long term shortage of qualified officers

New projects requiring priority action

Changes to guidance in respect of LDFs

Budgetary Constraints.

5.9 Consideration will be given to appropriate contingency arrangements, especially if this would lead to key Milestone dates not being met. In exceptional circumstances it may be necessary to prepare a revised Scheme where the programmes in the LDS may not have been met. The LDS is kept under review via the Legal Democratic and Planning Service Units Management meetings.

#### 6.0 Monitoring and Review of the Local Development Scheme

#### **Annual Monitoring Report**

6.1 The Government has placed increased importance on monitoring of progress on Plan preparation. The Local Development Scheme will therefore be subject to regular monitoring.

The Annual Monitoring Report (AMR) will:

- Explain progress on each part of the LDF and measure this against the timescales set out in the latest version of the LDS;
- Review the application and success of saved policies in the Gosport Borough Local Plan Review and other saved documents and in the new Local Plan when it has been prepared. Successive AMRs could focus on particular policies;
- Explain any significant changes in the previous period which will materially alter the content of the Local Development Scheme. These include a change in Government policy, new information arising from work on the evidence base or a new land release;
- Demonstrate that the Duty to Cooperate is being met
- Provide a Housing Trajectory.
- 6.2 Ten Annual Monitoring Reports have now been produced with the latest published in August 2014.

#### **Review of the Local Development Scheme**

6.3 The Council will continue to monitor the Local Development Scheme and prepare any further revision or update as appropriate.

#### **APPENDIX 1**

# DIRECTION UNDER PARAGRAPH 1(3) OF SCHEDULE 8 TO THE PLANNING AND COMPULSORY PURCHASE ACT 2004

# POLICIES CONTAINED IN THE GOSPORT BOROUGH LOCAL PLAN REVIEW ADOPTED MAY 2006

The Secretary of State for Communities and Local Government in exercise of the power conferred by paragraph 1(3) of Schedule 8 to the Planning and Compulsory Purchase Act 2004 directs that for the purposes of the policies specified in the Schedule (1) to this direction, paragraph 1(2)(a) of Schedule 8 to the Planning and Compulsory Purchase Act 2004 does not apply.

Signed by authority of the Secretary of State

JR Cheston.

John Cheston Senior Planning Officer Housing and Planning Directorate Government Office for the South East

6 May 2009

Printed on 100% recycled paper with 75% post-consumer



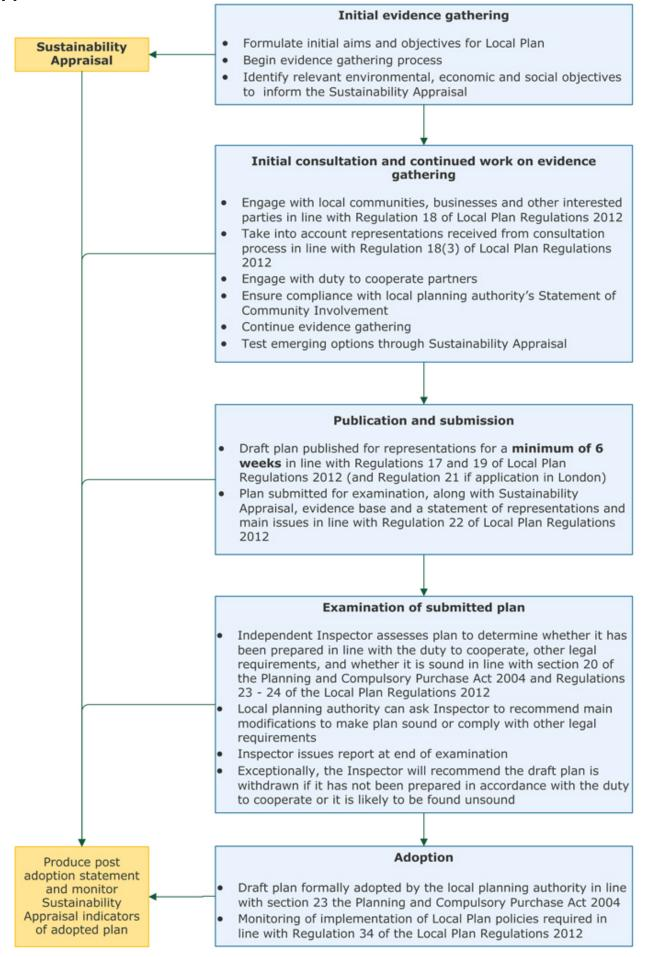
# SCHEDULE 1 POLICIES CONTAINED IN THE GOSPORT BOROUGH LOCAL PLAN REVIEW 2006

Policy Number	Policy Title/Purpose	
R/DP1	General Standards of Development within the Urban Area	
R/DP3	Provision of Infrastructure, Services and Facilities	
R/DP4	Mixed-use Developments	
R/DP9	Outdoor Advertisements	
R/DP10	Marine Parade Area of Special Character	
R/T1	Land Use and Transport	
R/T2	New Development	
R/T3	Internal Layout of Sites	
R/T4	Off-site Transport Infrastructure	
R/T5	South Hampshire Rapid Transit	
R/T6	Improvements to Public Transport	
R/T7	Gosport Bus Station/Ferry Interchange	
R/T8	New Roads Safeguarding of Proposed Routes	
R/T9	Cycleways and Footpaths	
R/T10	Traffic Management	
R/T11	Access and Parking	
R/T12	Protection of Existing Car Parks	
R/H2	Major Housing Proposals	
R/H3	Major Housing Proposals as part of a Mixed-Use Development	
R/H4	Housing Densities Type and Size	
R/H5	Affordable Housing	
R/H6	Change of Use of existing dwellings	
R/H8	Accommodation for the Elderly	
R/H9	Lifetime Homes	
R/H10	Residential Caravans and Mobile Homes	
R/H11	Sites for Gypsies and Travellers	
R/EMP1	Allocation of Land for Employment	
R/EMP2	Land Allocated for Employment Use as Part of Mixed-Use Development	
R/EMP3	Protection of Existing Employment Sites from Inappropriate Development	
R/EMP4	Marine Related Employment	
R/EMP5	Extension of Existing Employment Uses and Redevelopment of Redundant	
	Employment Sites	
R/EMP6	Development for Employment Uses within Urban Areas	
R/EMP7	Low Employment Generating Uses	

R/S1	Shopping and Commercial Allocations	
R/S2	Location of Additional Shopping & Leisure Floorspace	
R/S3	Principal and District Shopping Centres	
R/S4	Local and Neighbourhood Centres	
R/S5	Non 'Class A' Uses in Shopping Centres at Ground Floor	
R/S6	Residential Development at Ground Floor within Defined Shopping Centres	
R/S7	Use of Upper Floors	
R/S8	Local Shops Outside Defined Centres	
R/S9	Shopfronts and Commercial Facades	
R/S10	Protection of Commercial and Leisure Uses in Marine Parade Area of Special Character	
R/CF1	New or Improved Community and Health Facilities	
R/CF2	Protection of Existing Health and Community Facilities	
R/CF3	Provision of Community Facilities on Major Housing Development	
R/CF4	Provision of New Health and Community Facilities	
R/CF5	Development of Childcare and Day Care Facilities	
R/CF6	Provision of Educational Facilities	
R/CF7	Safeguarding of Land for the Provision of Additional Educational	
10017	Establishments	
R/CF8	Provision of Built Leisure Facilities	
R/CF9	Recreation and Leisure Allocations	
R/CF10	Protection of Existing Built Leisure Facilities	
R/CF11	Improvement or Development of Tourist Accommodation and Conference	
	Facilities	
R/CF12	Cemetery Provision	
R/BH1	Development in Conservation Areas	
R/BH2	Demolition in Conservation Areas	
R/BH3	Development Affecting Listed Buildings	
R/BH4	Demolition of a Listed Building	
R/BH5	The Local List	
R/BH6	Registered Historic Parks and Gardens	
R/BH7	Parks and Gardens of Local Historic Interest	
R/BH8	Archaeology and Ancient Monuments	
R/OS1	Development Outside of the Urban Areas	
R/OS2	Strategic Gaps	
R/OS3	Urban Gaps	
R/OS4	Protection of Existing Open Space	
R/OS5	New Open Space Provision	
R/OS6	Recreation Allocation in the Alver Valley	
R/OS7	Additional Open Space Allocations	
R/OS8	Recreational Space for New Residential Developments	
R/OS9	Allotment Gardens	
R/OS11	Protection of Areas of National Nature Conservation Importance	
R/OS12	Locally Designated Areas of Nature Conservation Importance	
R/OS13	Protection of Habitats Supporting Protected Species	

R/OS14	Biodiversity Action Plan	
R/CH1	Development within the Coastal Zone	
R/CH2	Pedestrian Access Along the Coast	
R/CH3	Reclamation and Dredging	
R/CH4	Marina Development	
R/CH5	Moorings	
R/ENV2	River and Groundwater Protection	
R/ENV3	Water Resources	
R/ENV4	Treatment of Foul Sewage and Disposal of Surface Water	
R/ENV5	Contaminated Land	
R/ENV7	Hazardous Substances	
R/ENV8	Development within the proximity of Hazardous Substances	
R/ENV9	Safeguarded Areas	
R/ENV10	Noise Pollution	
R/ENV11	Minimising Light Pollution	
R/ENV12	Air Quality	
R/ENV13	Telecommunications	
R/ENV14	Energy Conservation	
R/ENV15	Renewable Energy	

#### **Appendix 2** LOCAL PLAN PREPARATION PROCESS



#### **APPENDIX 3**

#### **Local Plans Profile**

#### **Gosport Borough Local Plan 2011-2029**

The Local Plan is a DPD which will set out the key elements of the planning framework for the area up to 2029 to take account of longer term requirements. It will comprise a vision and strategic objectives for the area, along with a spatial strategy including the identification of key regeneration areas and a key diagram having regard to other strategies such as the Local Transport Plan. It will allocate land for new development for housing, retail, economic development, recreation and community uses. It will also contain a series of Development Management policies which will provide more detailed guidance to assess planning applications. Importantly there will be a monitoring and implementation framework.

	Gosport Borough Local Plan 2011-2029		
Role	A key document providing a strategy for future planning of the Borough and policies to accommodate development requirements and provide a framework to assess planning applications		
Status	Development Plan Document.		
Extent	Gosport Borough Administrative Area.		
Conformity	General conformity with t	he National Planning Policy Framework.	
	Timetable		
Fvidence Gathering and Development of Evidence Base and liaison with Specialist Information providers  January 2012 - October 2012			
Consultation with Community Stakeholders on draft Plan (Preferred Options)		November 2012 - December 2012	
Publication Version <sup>1</sup> for consultation		August 2014	
Submission to Secretary of State		November 2014	
Public Examination		February 2015	
Inspector's report - Fact Check		April 2015	
Anticipated receipt of Inspector's Report		May 2015	
Provisional Date of Adoption		June 2015	

<sup>&</sup>lt;sup>1</sup> Sometimes referred to as the 'Pre Submission' version

#### **Document Production**

The Planning Policy Section of Gosport Borough Council will be the lead organisation, reporting to the Council's Economic Development Board. Final approval of the Local Plan for publication will be by the Council.

The document will be produced in close consultation with the Development Control, Transportation and Design & Conservation sections of the Council.

A number of evidence based studies will be prepared to inform the content of the Local Plan. These will include:

- StrategicHousing Market Assessment
- Strategic Housing Land Availability Assessment
- Viability Study
- Employment Land Review
- Commuting Survey
- Retail Capacity Study
- Strategic Flood Risk Assessment.
- Habitats Regulation Assessment to inform Appropriate Assessment
- Gypsy and Travellers Accommodation Needs Assessment (Hampshire-wide)
- Facilities Strategy
- Infrastrucutre Asssessment
- Transport Assessment
- Strategic Access to Gosport Study
- PUSH Green Infrastructure Strategy
- PUSH Spatial Strategy
- Open Space Monitoring Report
- Habitat Regulation Assessment

Other studies will be undertaken as resources allow, and where possible stakeholders will contribute key elements of the information base to inform the content of the Local Plan.

Elements of the evidence base will be provided by specialist information providers including consultants. Other data may be the subject of joint studies with neighbouring local planning authorities. The aim will be to establish an informed data base on which to develop the Local Plan.

The Local Plan will set out the key delivery policies and will have regard to the South Hampshire Sub Regional Strategy and the Local Transport Plan. It will be prepared in consultation with the Partnership for Urban South Hampshire as part of the the duty to cooperate with adjoining authorities. It will also relate closely to the Council's Sustainable Community Strategy and the spatial implications of that document.

The Sustainability Appraisal will be an integral part of developing the evidence base and informing policy.

#### **Gosport Borough Local Plan Review 2016-2036**

The Local Plan Review is a DPD which will set out the key elements of the planning framework for the area up to 2036 to take account of longer term requirements. It will comprise a review of the Gosport Local plan 2011-2029 andt will particularly have regard to the Review of the South Hampshire Strategy to be prepared by PUSH. This strategy is programmed to finalised by mid 2016. It will allocate land for new development for housing, retail, economic development, recreation and community uses. It will also contain a series of Development Management policies which will provide more detailed guidance to assess planning applications. Importantly there will be a monitoring and implementation framework.

	Gosport Borough Local Plan 2016-2036		
Role	A key document providing a strategy for future planning of the Borough and policies to accommodate development requirements and provide a framework to assess planning applications		
Status	Development Plan Document.		
Extent	Gosport Borough Administrative Area.		
Conformity	General conformity with the National Planning Policy Framework having regard to the PUSH South Hampshire Strategy 2016-2036		
	Time	etable	
of Evidence Base and liaison with Specialist Information providers  January 2016 – June 2017			
Consultation with Community Stakeholders on draft Plan (Preferred Options)		July 2017 – August 2017	
Publication Version <sup>2</sup> for consultation		August 2018	
Submission to Secretary of State		November 2018	
Public Examination		February 2019	
Inspector's report - Fact Check		April 2019	
Anticipated receipt of Inspector's Report		May 2019	
Provisional Dat	e of Adoption	June 2019	

-

<sup>&</sup>lt;sup>2</sup> Sometimes referred to as the 'Pre Submission' version

#### **Document Production**

The Planning Policy Section of Gosport Borough Council will be the lead organisation, reporting to the Council's Economic Development Board. Final approval of the Local Plan Review for publication will be by the Council.

The document will be produced in close consultation with the Development Control, Transportation and Design & Conservation sections of the Council.

A number of evidence based studies will be prepared to inform the content of the Local Plan. These will be determined as the review is commenced

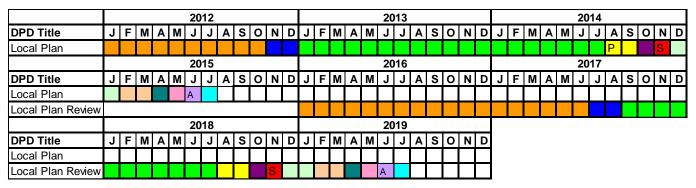
Elements of the evidence base will be provided by specialist information providers including consultants. Other data may be the subject of joint studies with neighbouring local planning authorities. The aim will be to establish an informed data base on which to develop the Local Plan.

The Local Plan Review will set out the key delivery policies and will have regard to the South Hampshire Strategy and the Local Transport Plan. It will be prepared in consultation with the Partnership for Urban South Hampshire as part of the the duty to cooperate with adjoining authorities. It will also relate closely to the Council's Sustainable Community Strategy and the spatial implications of that document.

The Sustainability Appraisal will be an integral part of developing the evidence base and informing policy.

#### **APPENDIX 4**

### **Programme for Gosport Borough Local Plans**



Evidence gathering	
Draft Plan consultation	
Consider representations and amend plan	
Consultation on Published plan	
Summary of responses	
Submission to Secretary of State	

Pre Examination	
Examination	
Inspector's Report - Fact Check	
Receipt and Implementation of Inspector's report	
Adoption	
Amend Policies Map	

Milestones:

C: Consulting statutory bodies on the scope of the SA

P: Publication of Local Plan

S: Submission of Development Plan Documents

A: Adoption of the Development Plan Document

## Gosport LDS 5th Review July 2014

### **GLOSSARY OF TERMS**

Allocations	Sites specifically identified on the Proposals Map for
Allocations	development.
A manual Manitanina	
Annual Monitoring	The annual report on progress in implementing the Local
Report (AMR)	Development Scheme.
Designations	Areas shown on the Policies Map to which specific policies apply
	(not allocations).
Development Plan	Under the Planning Acts, this is the prime consideration in the
	determination of planning applications.
Development Plan	Local planning document prepared by the local authority that is
Document (DPD)	subject to an independent public examination. It can cover a
	range of issues, and will set out the main spatial strategy, policies
	and proposals of the Council.
Local Development	Generic term for documents that can be included in the Local
Documents (LDDs)	Development Framework. Comprises Development Plan
	Documents, Supplementary Planning Documents and the
	Statement of Community Involvement.
Local Development	A portfolio of Local Development Documents that provides the
Framework (LDF)	framework for delivering the spatial strategy of the area. (DPDs,
	SPDs, LDS, AMR).
Local Development	Rolling three-year project plan for the preparation of Local
Scheme (LDS)	Development Documents.
Proposals Map or	Geographically expresses the policies and proposals of the
Policies Map	Development Plan Document and any saved policies.
PUSH	The Partnership for Urban South Hampshire comprising local
	authorities and other organisations.
Statement of	Sets out how the local planning authority involves the local
Community	community, businesses and other stakeholders in preparing and
Involvement (SCI)	reviewing its Local Development Documents and includes
	consultation arrangements for planning applications.
Strategic	Environmental assessment of policies, plans and programmes
Environmental	required under the European SEA Directive 2001/42/EC.
Assessment (SEA)	·
SPD	Supplementary Planning Documents that expand upon policies
	or proposals in Development Plan Documents.
Sustainability	A social, economic and environmental appraisal of strategy,
Appraisal (SA)	policies and proposals – required for the Regional Spatial
,	Strategy, all Development Plan Documents and Supplementary
	Planning Documents. The UK system of Sustainability Appraisal
	incorporates the European requirements of Strategic
	Environmental Assessment.
<u>l</u>	1

Gosport Borough Council is committed to equal opportunities for all.

If you need this document in large print, on tape, CD, in Braille or in another language, please ask.

Published: November 2014

Gosport Borough Council Town Hall, High Street, Gosport, Hampshire, PO12 1EB

Tel: (023) 9258 4242 www.gosport.gov.uk

